

Department of State Lands

775 Summer Street NE, Suite 100 Salem, OR 97301-1279 (503) 986-5200 FAX (503) 378-4844 www.oregon.gov/dsl

State Land Board

Tina Kotek Governor

Shemia Fagan Secretary of State

> Tobias Read State Treasurer

April 18, 2023

Rowan Percheron, LLC Attn: David Shiflett and Kenneth Davies 160 E. State Street, Ste 120 Traverse City, MN 49684

Re: WD # 2022-0436 Approved Wetland Delineation Report for Percheron Industrial Campus Morrow County; T3N R24E S28 TL100 (Portion)

Dear David Shiflett and Kenneth Davies:

The Department of State Lands has reviewed the wetland delineation report prepared by AKS Engineering & Forestry, LLC for the site referenced above. Please note that the study area includes only a portion of the tax lot described above (see the attached maps). Based upon the information presented in the report, a site visit on April 11, 2023, and additional information submitted upon request, we concur with the wetland and waterway boundaries as mapped in revised Figure 5 of the report. Please replace all copies of the preliminary wetland map with this final Department-approved map.

Within the study area, one wetland (Wetland A, totaling approximately 1.75 acres) and one waterway (Intermittent Water 1) were identified. The wetland and water are subject to the permit requirements of the state Removal-Fill Law. Under current regulations, a state permit is required for cumulative fill or annual excavation of 50 cubic yards or more in wetlands or below the ordinary high-water line (OHWL) of the waterway (or the 2-year recurrence interval flood elevation if OHWL cannot be determined).

This concurrence is for purposes of the state Removal- Fill Law only. We recommend that you attach a copy of this concurrence letter to any subsequent state permit application to speed application review. Federal, other state agencies or local permit requirements may apply as well. The U.S. Army Corps of Engineers will determine jurisdiction under the Clean Water Act, which may require submittal of a complete Wetland Delineation Report.

Please be advised that state law establishes a preference for avoidance of wetland impacts. Because measures to avoid and minimize wetland impacts may include reconfiguring parcel layout and size or development design, we recommend that you work with Department staff on appropriate site design before completing the city or county land use approval process.

This concurrence is based on information provided to the agency. The jurisdictional determination is valid for five years from the date of this letter unless new information necessitates revision. Circumstances under which the Department may change a determination are found in OAR 141-090- 0045 (available on our web site or upon request). In addition, laws enacted by the legislature and/or rules adopted by the Department may result in a change in jurisdiction; individuals and applicants are subject to the regulations that are in effect at the time of the removal-fill activity or complete permit application. The applicant, landowner, or agent may submit a request for reconsideration of this determination in writing within six months of the date of this letter.

Thank you for having the site evaluated. If you have any questions, please contact the Jurisdiction Coordinator for Morrow County, Jessica Salgado, at (541) 388-6421.

Sincerely,

Bt Ryan

Peter Ryan, SPWS Aquatic Resource Specialist

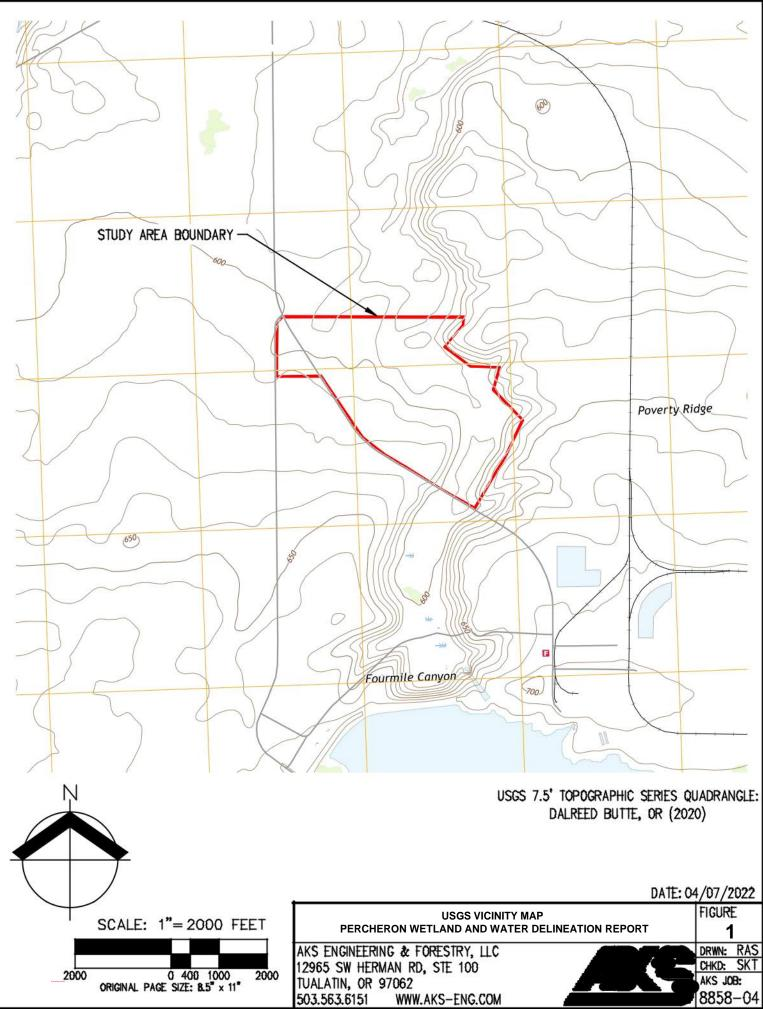
Enclosures

ec: Sonya Templeton, AKS Engineering & Forestry, LLC Morrow County Planning Department Michael Neal, US Army Corps of Engineers Richard Fitzgerald, DSL

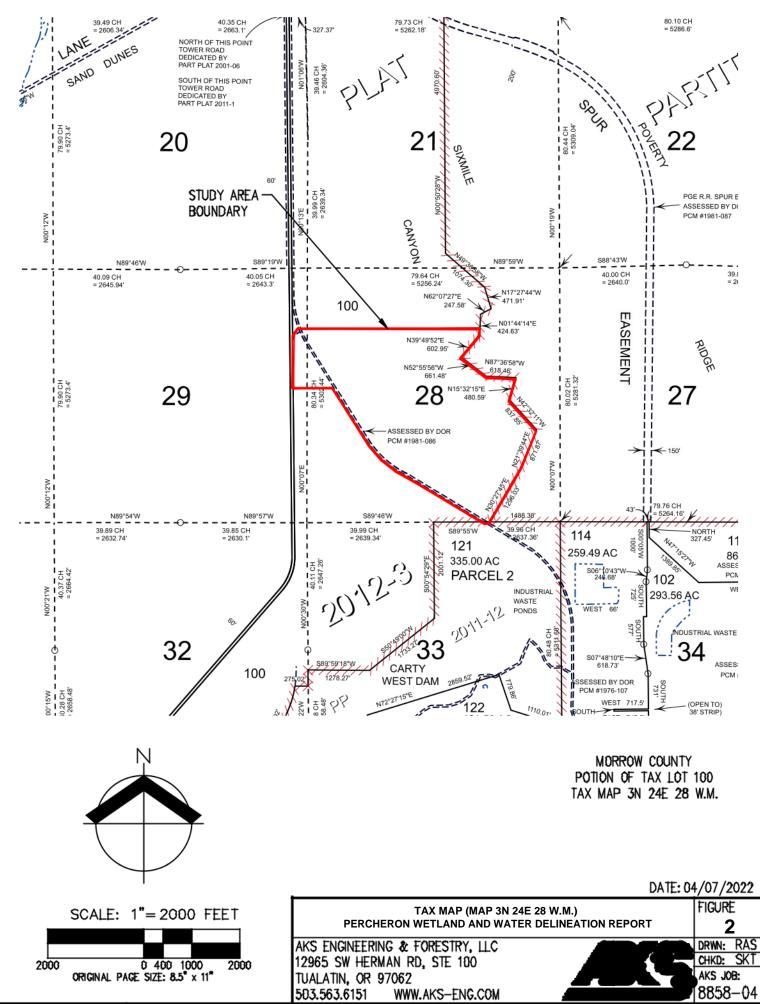
DocuSign Envelope ID: 81D551B1-7D61-4D49-A8A0-AC68E7362EF6

A complete report and signed report cover form, along with applicable review fee, are required before a report review timeline can be initiated by the Department of State Lands. All applicants will receive an emailed confirmation that includes the report's unique file number and other information. Ways to submit report: Ways to pay review fee:

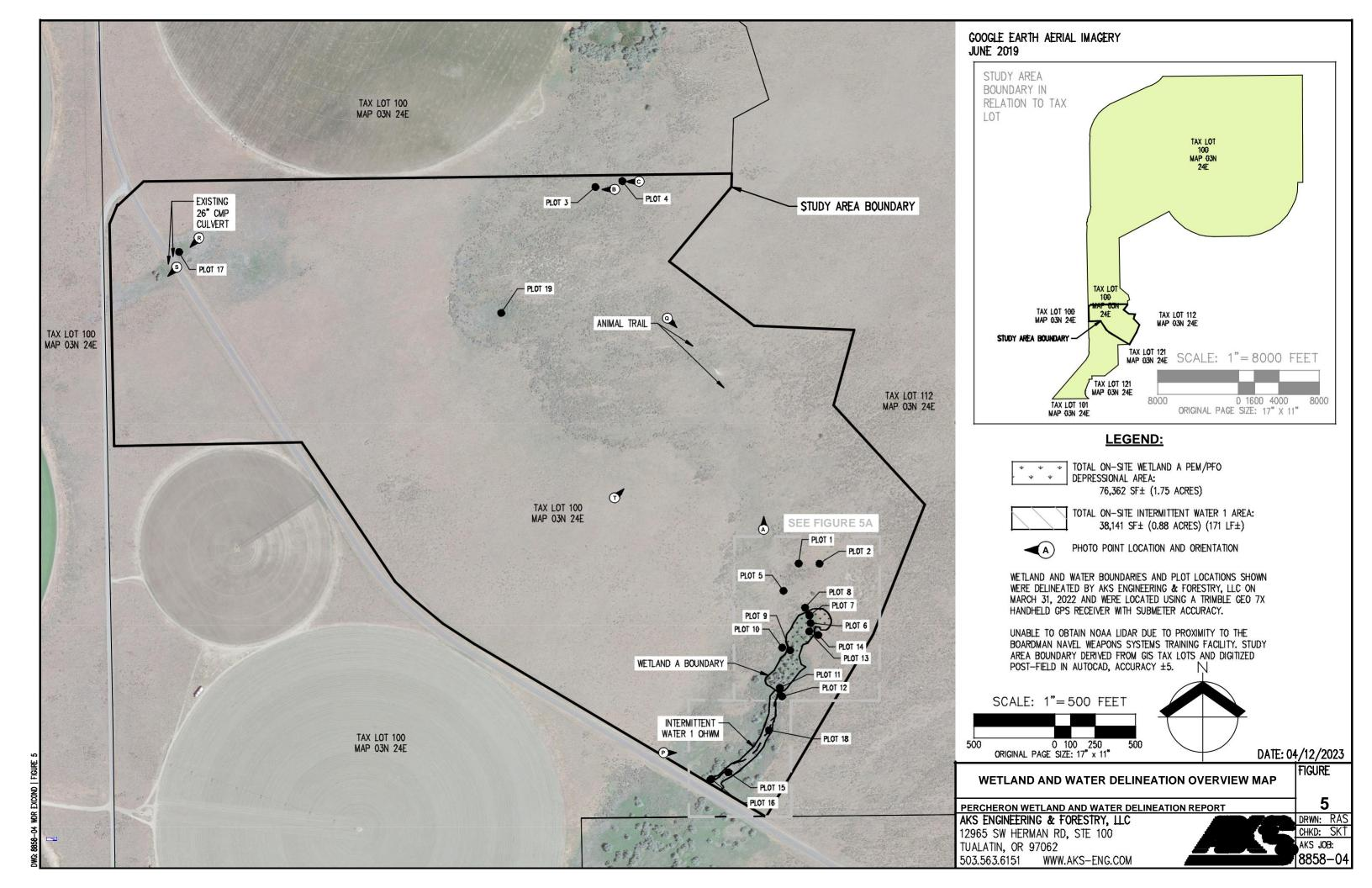
ways to submit report:	Ways to pay review fee:
 Under 50MB - A single unlocked PDF can be emailed to: wetland.delineation@dsl.oregon.gov. 50MB or larger - A single unlocked PDF can be uploaded to DSL's B After upload notify DSL by email at: wetland.delineation@dsl.oregon.gov. <u>OR</u> a hard copy of the unbound report and signed cover form can be Department of State Lands, 775 Summer Street NE, Suite 100, Salen 	gov. Lands attached to the unbound mailed hardcopy <u>OR</u> mailed to: Oregon attached to the complete signed cover form if report
Contact and Authorization Information	
X Applicant D Owner Name, Firm and Address:	Business phone # (231) 218-6278
Rowan Green Data, LLC. ATTN: David Shiflett	Mobile phone # (optional)
160 E State Street, Ste 120	E-mail: dshiflett@rowandigit.al
Traverse City, MI 49684	
X Authorized Legal Agent, Name and Address (if different)): Business phone #
Kenneth Davies	Mobile phone # (optional)
160 E State Street, Ste 120	E-mail:
Traverse City, MI 49684	kdavis@rowandigit.al
I either own the property described below or I have legal authority to allow access to the property. I authorize the Department to access the property for the purpose of confirming the information in the report, after prior notification to the primary contact. Typed/Printed Name: Kenneth Davies Signature: kenneth Davies	
	site access: Please contact David Shiflett prior to site visit
Project and Site Information	L - 110 - 15 709042
Project Name: Percheron	Latitude: 45.708042 Longitude: -119.815957 decimal degree - centroid of site or start & end points of linear project
Proposed Use:	Tax Map # Section 28 03N 24E
Industrial Campus	Tax Lot(s) Portion of 100
	Tax Map #
Project Street Address (or other descriptive location):	Tax Lot(s)
North of Tower Road and Carty Reservoir	Township 03N Range 24E Section 28 QQ
enterenten et en la enterenten en enterenten en en enterenten et en enterenten et en enterenten et enterenten et enterenten et en enterenten et en enterenten et enter	Use separate sheet for additional tax and location information
City: Boardman County: Morrow	Waterway: N/A River Mile: NA
Wetland Delineation Information	
Wetland Consultant Name, Firm and Address:	Phone # (503) 563-6151
Sonya Templeton	Mobile phone # (if applicable)
AKS Engineering & Forestry 12965 SW Herman Road, Suite 100	E-mail: templetons@aks-eng.com
Tualatin, OR 97062	
The information and conclusions on this form and in the attached report are true and correct to the best of my knowledge.	
Consultant Signature:	Date: 8 8 2022
Primary Contact for report review and site access is	
	Total Wetland Acreage: 1.75
Check Applicable Boxes Below	
R-F permit application submitted	X Fee payment submitted \$ 500
Mitigation bank site	Resubmittal of rejected report (\$100)
EFSC/ODOE Proj. Mgr:	Request for Reissuance. See eligibility criteria. (no fee)
Wetland restoration/enhancement project	DSL # Expiration date
 (not mitigation) Previous delineation/application on parcel 	
If known, previous DSL #	LWI shows wetlands or waters on parcel Wetland ID code
For Office Use Only	
DSL Reviewer: Fee Paid Date:	
Date Delineation Received: <u>8</u> / <u>8</u> / <u>22</u>	DSL App.#

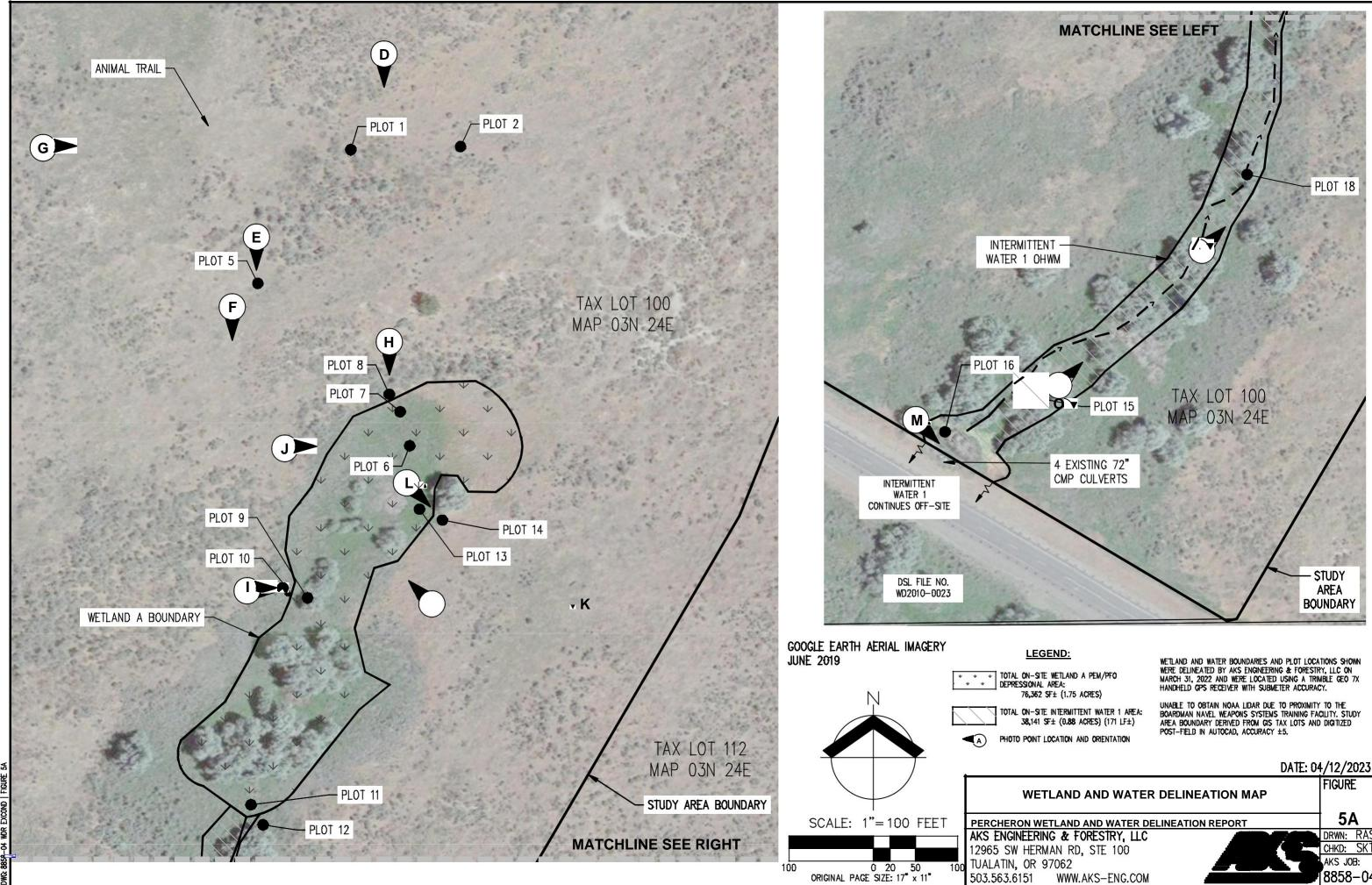


DWG: 8858-04 BACKGROUND FIGURES | FIGURE 1



DWG: 8858-04 BACKGROUND FIGURES | FIGURE 2





DRWN: RAS CHKD: SK1 8858-04 WWW.AKS-ENG.COM