

EDR Aerial Photo Decade Package

10/06/21

Site Name: Client Name:

Proposed Percheron Data Cen Terracon

Tower Road 700 NE 55th Avenue
Boardman, OR 97818 Portland, OR 97213
EDR Inquiry # 6687465.8 Contact: Riley Tauer



Environmental Data Resources, Inc. (EDR) Aerial Photo Decade Package is a screening tool designed to assist environmental professionals in evaluating potential liability on a target property resulting from past activities. EDR's professional researchers provide digitally reproduced historical aerial photographs, and when available, provide one photo per decade.

Search Results:

<u>Year</u>	<u>Scale</u>	<u>Details</u>	Source
2016	1"=750'	Flight Year: 2016	USDA/NAIP
2012	1"=750'	Flight Year: 2012	USDA/NAIP
2009	1"=750'	Flight Year: 2009	USDA/NAIP
2006	1"=750'	Flight Year: 2006	USDA/NAIP
2001	1"=750'	Acquisition Date: January 01, 2001	USGS/DOQQ
1994	1"=750'	Acquisition Date: May 07, 1994	USGS/DOQQ
1977	1"=750'	Flight Date: July 01, 1977	USGS
1952	1"=750'	Flight Date: September 21, 1952	USGS

When delivered electronically by EDR, the aerial photo images included with this report are for ONE TIME USE ONLY. Further reproduction of these aerial photo images is prohibited without permission from EDR. For more information contact your EDR Account Executive.

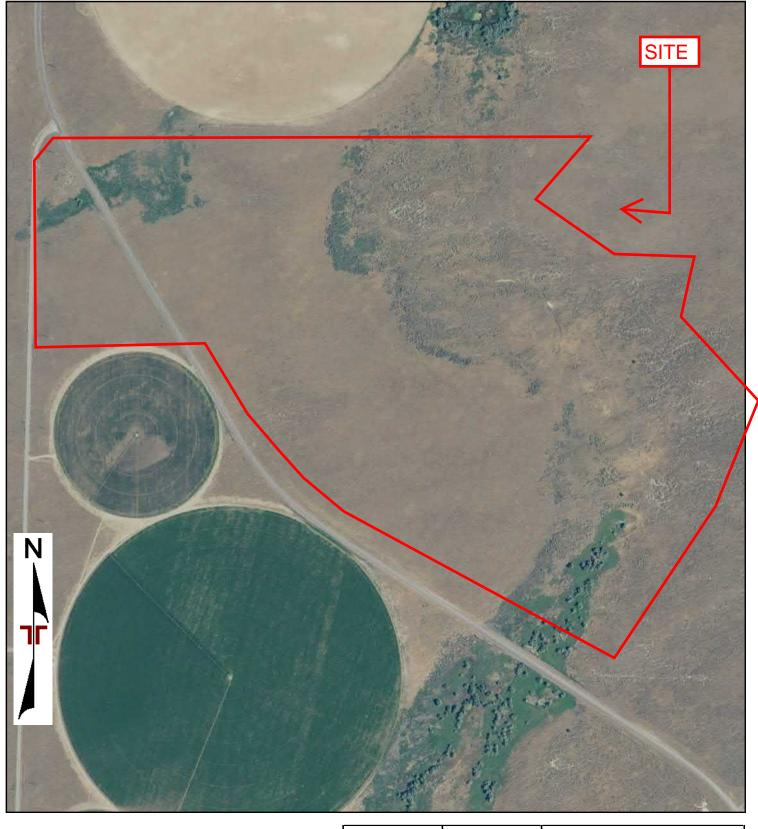
Disclaimer - Copyright and Trademark Notice

This Report contains certain information obtained from a variety of public and other sources reasonably available to Environmental Data Resources, Inc. It cannot be concluded from this Report that coverage information for the target and surrounding properties does not exist from other sources. NO WARRANTY EXPRESSED OR IMPLIED, IS MADE WHATSOEVER IN CONNECTION WITH THIS REPORT. ENVIRONMENTAL DATA RESOURCES, INC. SPECIFICALLY DISCLAIMS THE MAKING OF ANY SUCH WARRANTIES, INCLUDING WITHOUT LIMITATION, MERCHANTABILITY OR FITNESS FOR A PARTICULAR USE OR PURPOSE. ALL RISK IS ASSUMED BY THE USER. IN NO EVENT SHALL ENVIRONMENTAL DATA RESOURCES, INC. BE LIABLE TO ANYONE, WHETHER ARISING OUT OF ERRORS OR OMISSIONS, NEGLIGENCE, ACCIDENT OR ANY OTHER CAUSE, FOR ANY LOSS OF DAMAGE, INCLUDING, WITHOUT LIMITATION, SPECIAL, INCIDENTAL, CONSEQUENTIAL, OR EXEMPLARY DAMAGES. ANY LIABILITY ON THE PART OF ENVIRONMENTAL DATA RESOURCES, INC. IS STRICTLY LIMITED TO A REFUND OF THE AMOUNT PAID FOR THIS REPORT. Purchaser accepts this Report "AS IS". Any analyses, estimates, ratings, environmental risk levels or risk codes provided in this Report are provided for illustrative purposes only, and are not intended to provide, nor should they be interpreted as providing any facts regarding, or prediction or forecast of, any environmental risk for any property. Only a Phase I Environmental Site Assessment performed by an environmental professional can provide information regarding the environmental risk for any property. Additionally, the information provided in this Report is not to be construed as legal advice.

Copyright 2021 by Environmental Data Resources, Inc. All rights reserved. Reproduction in any media or format, in whole or in part, of any report or map of Environmental Data Resources, Inc., or its affiliates, is prohibited without prior written permission.

EDR and its logos (including Sanborn and Sanborn Map) are trademarks of Environmental Data Resources, Inc. or its affiliates. All other trademarks used herein are the property of their respective owners.







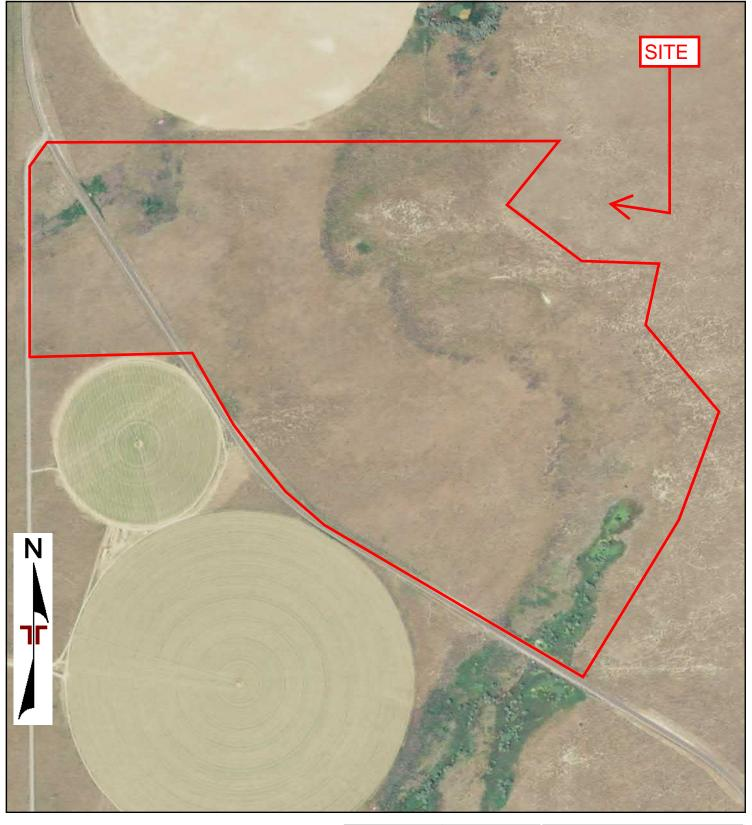
Portland, OR 97213

Proposed Percheron Data Center Tower Road Boardman, OR 97818

2016 AERIAL PHOTOGRAPH

 \sim





Terracon
700 NE 55th Avenue

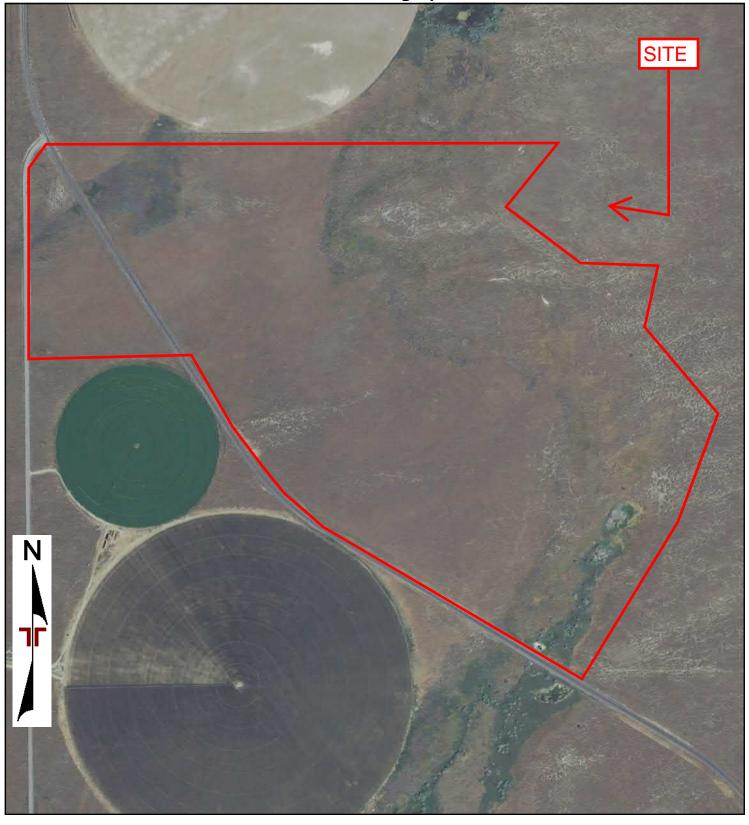
Portland, OR 97213

Proposed Percheron Data Center Tower Road Boardman, OR 97818

2012 AERIAL PHOTOGRAPH

С





Project Manager:	Project No:
	82217193
Drawn By:	Scale:
	As Shown
Checked By:	File Name:
Approved By:	Date:
	2009

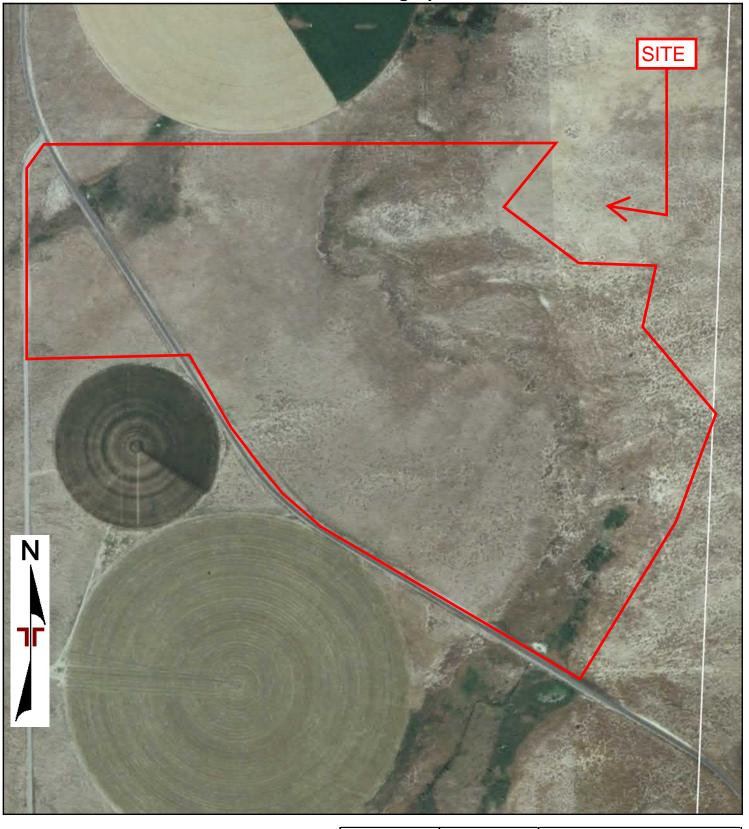


2009 AERIAL PHOTOGRAPH				
Proposed Percheron Data Center				
Tower Road				
Boardman, OR 97818				

С



Aerial Photograph



0 Feet 750 1500 3000

Project Manager:	Project No:
	82217193
Drawn By:	Scale:
	As Shown
Checked By:	File Name:
Approved By:	Date:
1	II 2006

700 NE 55th Avenue

Portland, OR 97213

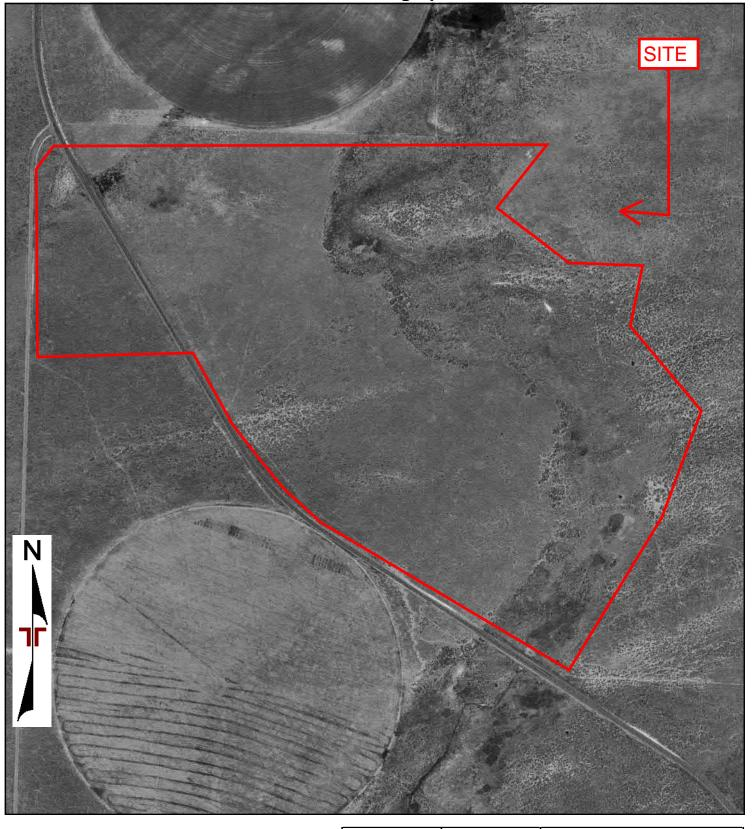
Proposed Percheron Data Center Tower Road Boardman, OR 97818

2006 AERIAL PHOTOGRAPH

С







2001

Terracon

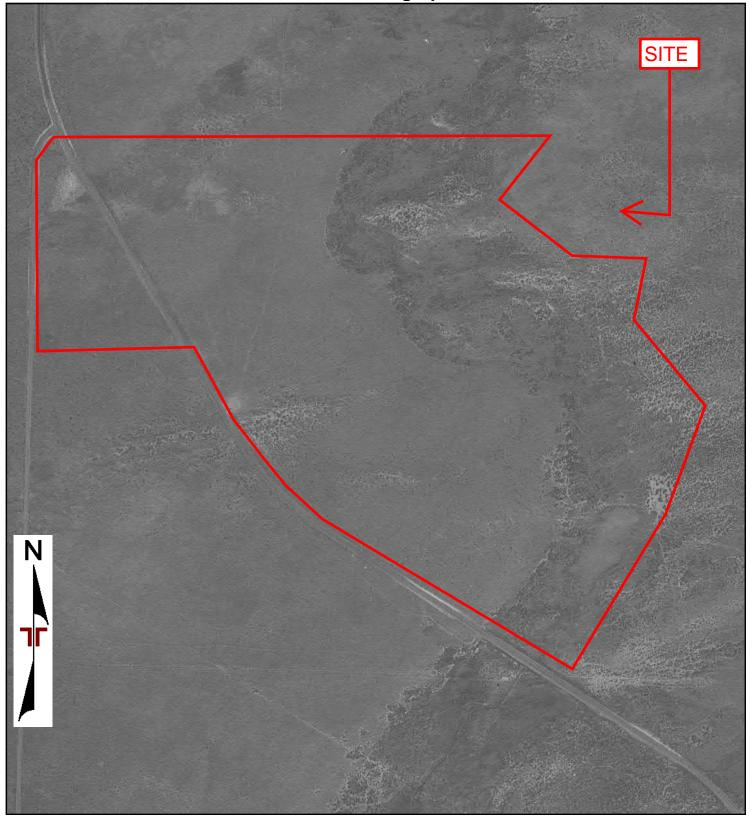
700 NE 55th Avenue Portland, OR 97213 2001 AERIAL PHOTOGRAPH

Proposed Percheron Data Center
Tower Road
Boardman, OR 97818

Appendix

C





Project Manager:	Project No:
	82217193
Drawn By:	Scale:
	As Shown
Checked By:	File Name:
Approved By:	Date:
	1994

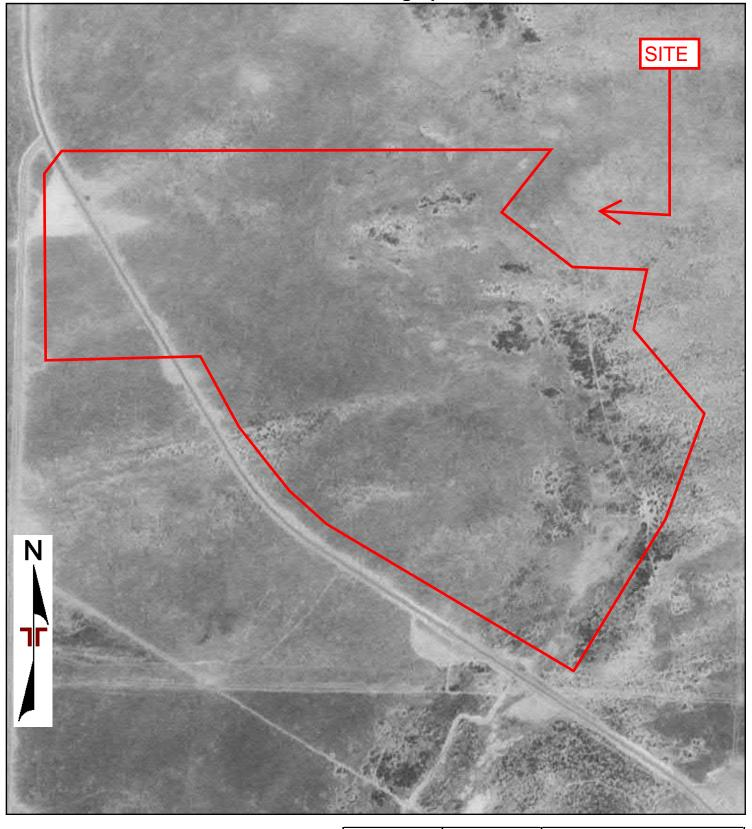


Portland, OR 97213

1994 AERIAL PHOTOGRAPH
Proposed Percheron Data Center
Tower Road
Boardman, OR 97818

С





Project Manager:	Project No:
	82217193
Drawn By:	Scale:
	As Shown
Checked By:	File Name:
Approved By:	Date:
	1977

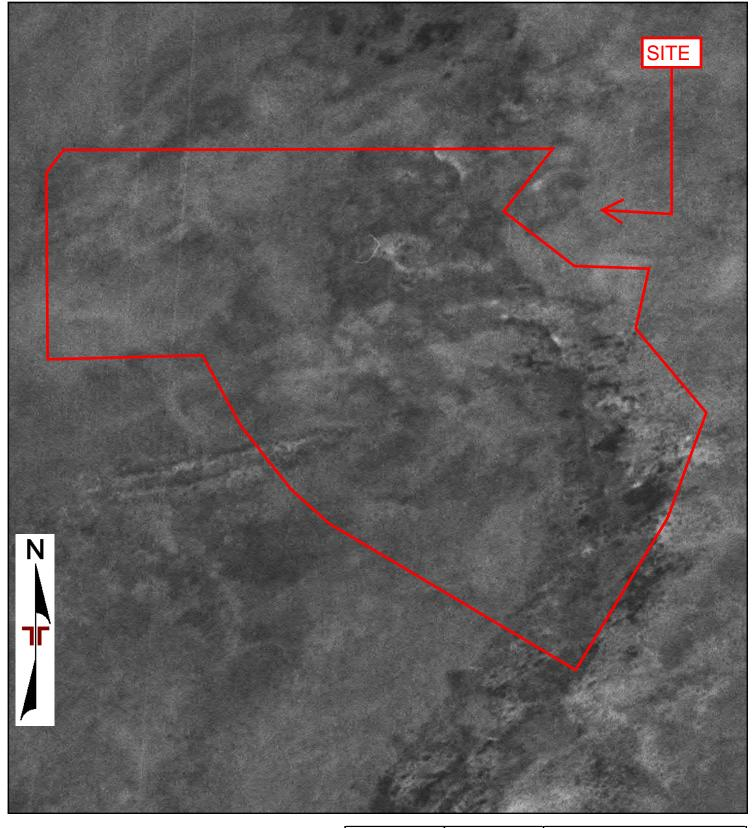
Terracon
700 NE 55th Avenue

Portland, OR 97213

1977 AERIAL PHOTOGRAPH
Proposed Percheron Data Center
Tower Road
Boardman, OR 97818

С





0 Feet 750 1500

Project Manager: Project No: 82217193

Drawn By: Scale: As Shown

Checked By: File Name:

Approved By: Date: 1952



Portland, OR 97213

Proposed Percheron Data Center Tower Road Boardman, OR 97818

1952 AERIAL PHOTOGRAPH

Appendix

3000